WEST SUSSEX COUNTY COUNCIL

((CRAWLEY BOROUGH) (PARKING PLACES AND TRAFFIC REGULATION)

(CONSOLIDATION) ORDER 2010)

(NORTH ROAD & TINSLEY LANE AMENDMENT)

ORDER 2020



**CRAWLEY: LOCATION OF WAITING RESTRICTIONS** 23 25 28 29 30 24 26 27 143000 <sup>1</sup>43<sup>000</sup> 42 42 41 41 40 40 39 39 38 38 37 37 36 36 35 35 34 34 TQ 133<sup>000</sup> 22 133000 24 25 26 27 23 28 29 30 KEY: **OS.TILE GRID** PARKING TILE GRID LOCATION OF WAITING RESTRICTIONS PARISH BOUNDARY CONTROLLED PARKING ZONE BOUNDARY **ROAD NETWORK** West Sussex County Council Ν WEST SUSSEX COUNTY COUNCIL Highways & Transport west ((CRAWLEY BOROUGH) (PARKING PLACES AND The Grange TRAFFIC REGULATION)(CONSOLIDATION) ORDER 2010) **Tower Street** 



Chichester West Sussex

PO19 1RH

(NORTH ROAD & TINSLEY LANE AMENDMENT) ORDER 2020

LOCATION OF WAITING RESTRICTIONS

Reproduced from or based upon 2017 Ordnance Survey mapping with permission of the Controller of HMSO (c) Crown Copyright reserved. Unauthorised reproduction infringes Crown copyright and may lead to prosecution or civil proceedings West Sussex County Council Licence No. 100023447

SCALE: 1:40000 DATE: 13/01/2020

## **Key for Waiting Restrictions**

All areas over which the provision of the orders apply are defined by the shaded areas as shown on the following plans plus a contiguous area not indicated on the plans of verge and/or footway between the carriageway edge and the highway boundary. The plans in this schedule are based upon grid references of the Ordnance Survey National Grid defined by the OSGB 36 triangulation.

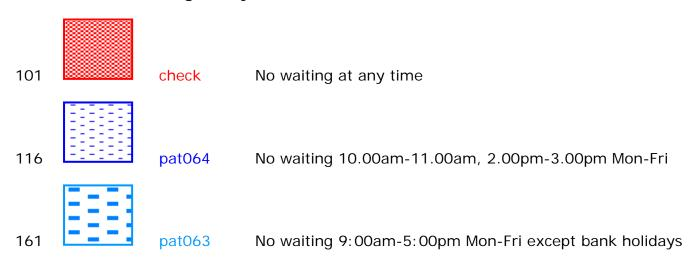
# Prohibition of waiting at any time

# Specified Vehicles

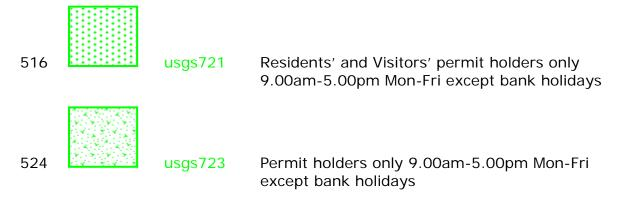
check



Disabled persons vehicles at any time



#### **Residents Parking**



#### **Free Limited Waiting**



## WEST SUSSEX COUNTY COUNCIL ((CRAWLEY BOROUGH) (PARKING PLACES AND TRAFFIC REGULATION) (CONSOLIDATION) ORDER 2010) (NORTH ROAD & TINSLEY LANE AMENDMENT) ORDER 2020

West Sussex County Council in exercise of their powers under Sections 1 (1) 2 (1) and (2), 4 (2), 45, 46, 49 and 53 and Part IV of Schedule 9 of the Road Traffic Regulation Act 1984 "the Act" as amended and of all other enabling powers and after consultation with the chief officer of police in accordance with Part III of Schedule 9 to the Act hereby make the following Order:-

- 1. This Order shall come into operation on the 13<sup>th</sup> day of January 2020 and may be cited as "West Sussex County Council ((Crawley Borough) (Parking Places and Traffic Regulation) (Consolidation) Order 2010) (North Road & Tinsley Lane Amendment) Order 2020.'
- 2. The "West Sussex County Council (Crawley Borough) (Parking Places and Traffic Regulation) (Consolidation) Order 2010" is hereby amended by the deletion from it of the plans specified in the First Schedule to this Order and the substitution of the plans attached in the Second Schedule to this Order.

#### FIRST SCHEDULE Plans to be deleted

TQ2837NWS (Sheet Issue No. 3) TO2838NWS (Sheet Issue No.2)

#### SECOND SCHEDULE Plans to be substituted (as attached)

TQ2837NWS (Sheet Issue No. 4) TO2838NWS (Sheet Issue No. 3)

THE COMMON SEAL of WEST SUSSEX COUNTY COUNCIL was hereto affixed

the SEVENTH in the presence of:

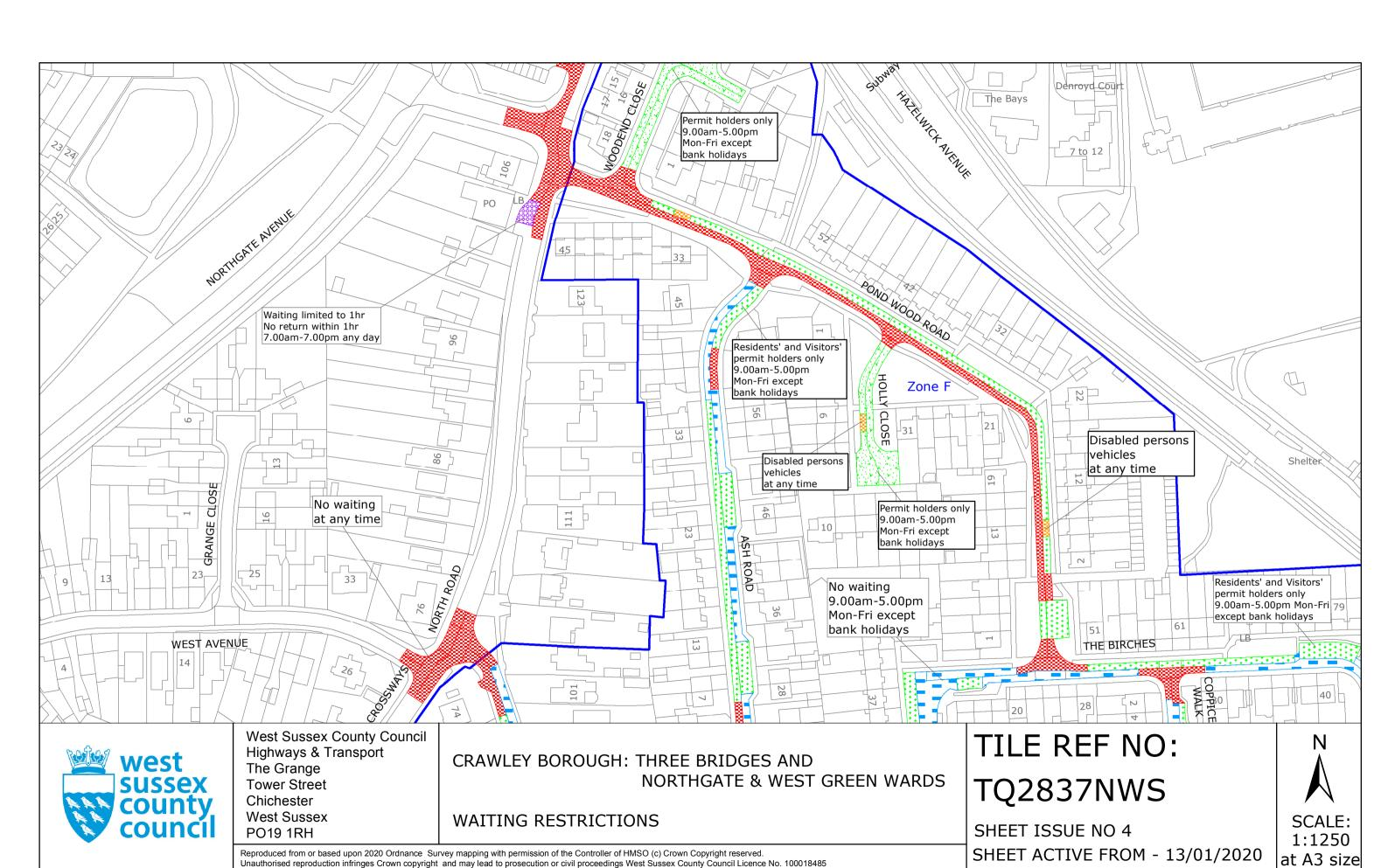
Authorised Signatory

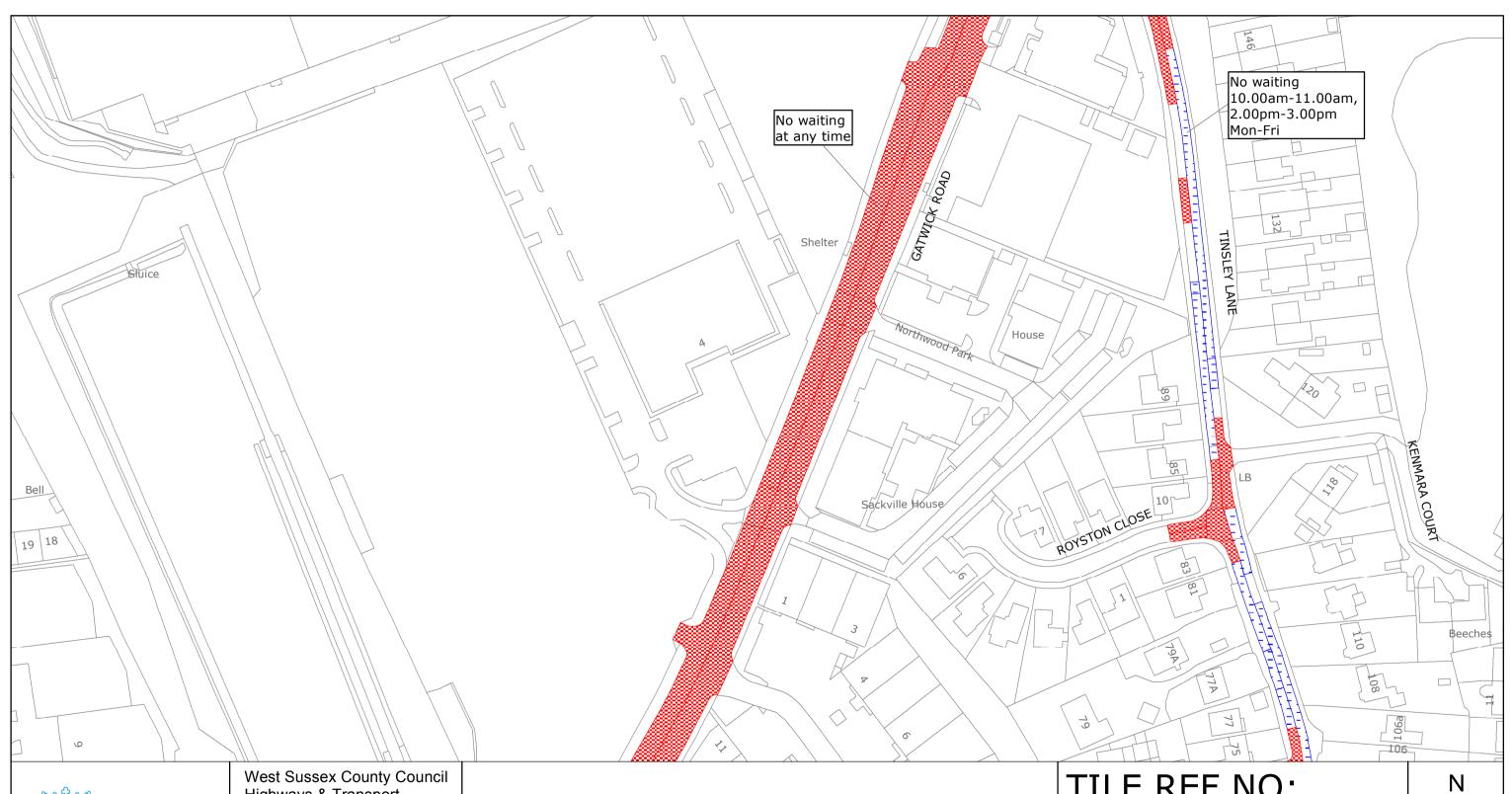
I HEREBY CERTIFY THIS TO BE A TRUE COPY OF THE

ORIGINAL POCUMENT

Authorised O

WEST SUSSEX COUNTY COUNCIL







West Sussex County Council Highways & Transport The Grange Tower Street Chichester West Sussex PO19 1RH

CRAWLEY BOROUGH: THREE BRIDGES AND LANGLEY GREEN & TUSHMORE WARDS

WAITING RESTRICTIONS

Reproduced from or based upon 2020 Ordnance Survey mapping with permission of the Controller of HMSO (c) Crown Copyright reserved.
Unauthorised reproduction infringes Crown copyright and may lead to prosecution or civil proceedings West Sussex County Council Licence No. 100018485

# TILE REF NO: TQ2838NWS

SHEET ISSUE NO 3 SHEET ACTIVE FROM - 13/01/2020

